Port Perry Star

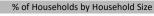
ad[®]reach

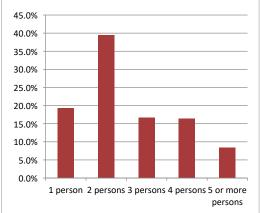
Market Information

| Average Household Spending / Yr | | | |
|------------------------------------|----|-------|--|
| Mortgage payments | \$ | 6,987 | |
| Cell Phone, Pager & Services | \$ | 1,550 | |
| Internet Access Services | \$ | 600 | |
| Home Renovations | \$ | 1,996 | |
| Retirement & pension fund payments | \$ | 2,406 | |
| Lotteries | \$ | 904 | |
| Health Insurance | \$ | 593 | |
| Household appliances | \$ | 780 | |
| Furnishings | \$ | 2,057 | |
| Computer hardware | \$ | 302 | |
| Auto/Truck Purchase | \$ | 8,157 | |
| Auto/Truck Rental or Lease | \$ | 301 | |
| Air Travel | \$ | 511 | |

| Age of Home Owners | | | | |
|--------------------|-------|-------|--|--|
| 15 to 24 years | 85 | 0.8% | | |
| 25 to 34 years | 963 | 9.5% | | |
| 35 to 44 years | 1,247 | 12.3% | | |
| 45 to 54 years | 1,637 | 16.1% | | |
| 55 to 64 years | 2,536 | 25.0% | | |
| 65 to 74 years | 2,098 | 20.6% | | |
| 75 years or over | 1,597 | 15.7% | | |
| | | | | |

| Population & Household Summary | | | |
|-----------------------------------|--------|--|--|
| Total Population | 26,653 | | |
| Population Growth 2016-2021 | 1.4% | | |
| Population Growth 2021-2026 | 2.0% | | |
| | | | |
| Total Households | 10,162 | | |
| Household Growth 2016-2021 | 1.8% | | |
| Household Growth 2021-2026 | 1.7% | | |
| | | | |
| % of Households with Children | 43.0% | | |
| % of Households - Married w/ Kids | 33.1% | | |
| % of Households - Single Parent | 9.9% | | |
| | | | |

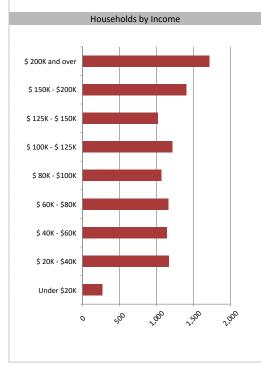




Age Cohorts Population: 25 yrs and under 6,545 24.6% 8,830 Population: 25-54 yrs 33.1% Population: Over 55 yrs 11,277 42.3% Median Age 48.9 Age Distribution 85+ 80 to 84 75 to 79 70 to 74 65 to 69 60 to 64 55 to 59 50 to 54 45 to 49 40 to 44 35 to 39 30 to 34 25 to 29 20 to 24

Household Income

| Average Household Income | \$126,012 |
|--------------------------|-----------|
| Median Household Income | \$105,705 |



Visible Minorities & Language

| Population by Visible Minority | | |
|--------------------------------|-------|----|
| Chinese | 0.4% | |
| South Asian | 0.8% | |
| Black | 0.7% | |
| Filipino | 0.3% | |
| Latin American | 0.2% | |
| Southeast Asian | 0.3% | |
| Arab | 0.1% | |
| West Asian | 0.0% | |
| Korean | 0.2% | |
| Japanese | 0.1% | |
| Visible minority, n.i.e. | 0.3% | |
| Multiple visible minorities | 0.2% | |
| Population by Mother Tongue | | |
| Single Responses | 99.3% | |
| English | 92.7% | |
| French | 1.1% | 1 |
| Non-Official languages | 5.5% | 1 |
| Multiple responses | 0.7% | I. |
| | | |

Educational Attainment (15 Yrs +)

15 to 19

10 to 14

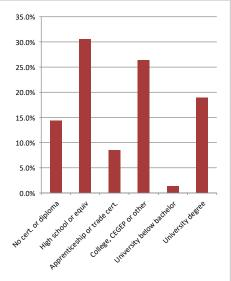
5 to 9

0 to 4

0 500

1,000 1,500 2,000 2,500 3,000

% of Population by Education



Summary Report

April 20, 2022

Port Perry Star

Map Feit IVIII Vroomanton 4 Sunderland Vallentyne Mt Horeb 28 10 35 12 Valentia Blackwater Franklin Sonya 28 Newman's 57 Beach Wick Viewlake Brunswick skdale Seagrave 23 ick's Beach Lifford Saintfield 2 Victoria Corners Scugog 32 Yelverton Caesarea Scugog Centre Marsh Hill Greenbank Nestleton 57 Nestleton Station Ballyduff 47 7A Burto Manvers 1 Lotus Gerrow's Beach 35 Uxbridge Blackstock 8 Port Perry 12 47 115 Epsom [7A] 2 19 Manchester Purple Hill Utica 57 Park Burketon Shirley Station Coppin's Corners 115 Prospect 20 1 Leskard Enfield Kirby Enniskillen Glen Major 3 Tyrone 5 12 57 miles Coorle [34] Map data ©2022 Google 5

adøreach

Distribution Map

Powered by Sitewise Pro